


Air-quality Aware Bicycle Routing with



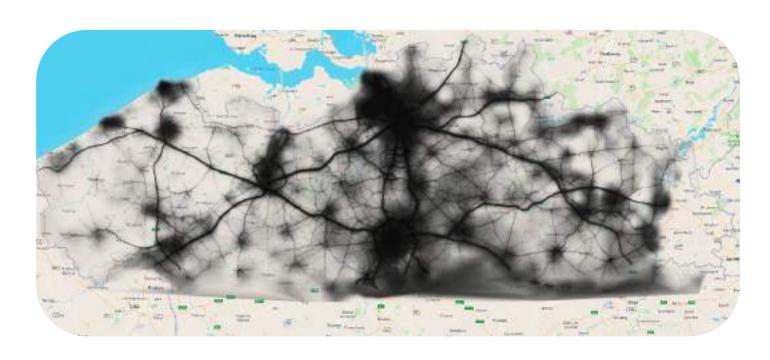
Pavol Žilecký **STAND G5**



Cyclists are exposed to air-pollution







High resolution air-pollution data: Flanders

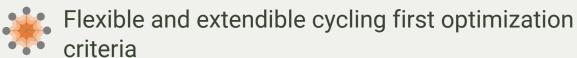



Multi-criteria Bicycle Routing Engine

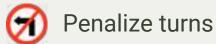




Developed specially for cyclists







Multi-criteria Bicycle Routing Engine





Continuously learning from GPS tracks



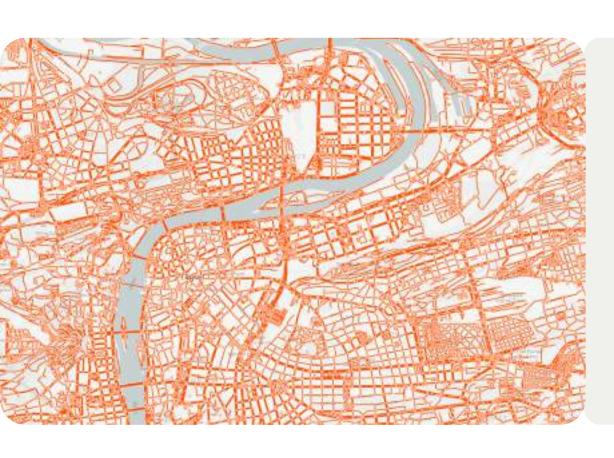
Learns where cyclists really riding



Correct map data

Multi-criteria Bicycle Routing Engine





- Personalized
- **(1)** Time-Dependent
- Multi-Purpose Routes
- **†** Community-enrinched



Cleanest Air Routes Air-quality-aware bicycle routing





Map Data

Elevation Data

GPS Tracks Data

Traffic Intensity Data

Integration

Route Network Model

Routing

Multi-criteria Bicycle
Routing Engine

Travel Time

Popularity

Cycling Comfort

Safety

Webs & Mobile Apps



API







Cleanest Air Routes Air-quality-aware bicycle routing



Input Data

Map Data

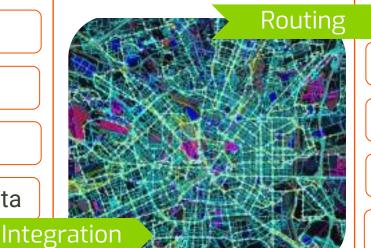
Elevation Data

GPS Tracks Data

Traffic Intensity Data

Air-quality Data

Route Network Model



Multi-criteria Bicycle Routing Engine

Travel Time

Popularity

Cycling Comfort

Safety

Pollution Exposure / Air-quality

Webs & Mobile Apps



API









Belgium Cleanest Air Routes *** +





Bicycle Routing App with Web Frontend



Advance Bicycle Routing Engine



Cleanest Air Bicycle Routes – avoiding highly polluted routes



Detailed Cycling Maps



Belgium Coverage



Launch: September



Air-quality Aware Bicycle Routing with



Pavol Žilecký **STAND G5**