

Velo-dty Baile Årho Charb 2019 Combdheil Rothalochta Dombanda 24 - 28 Meithamh, 2019 Velo-dty Dublin 2019 Global Cycling Conference 24 - 28 June, 2019 www.velo-city2019.com

South Campshires Cycleway National Conference Centre 25th June 2019



Gerard O'Connell, Fellow CEng, Senior Engineer, Flood Projects & Water Framework Directive Division.



Coastal & River Cycleways


Cycleways associated with Flood Alleviation

- South Campshires
- Dollymount/Clontarf Promenade
- Dodder River, ongoing, three Local Authorities
- Santry/Mayne River, concept stage
- Camac River, concept stage
- Sandymount Promenade, concept stage.



- Opposite side of river Liffey Estuary
- 700m long
- Linked to flood defence walls.
- Reduced traffic lanes
- Removal of some parking and loading bays
- Raised from road traffic for safety
- Over 100 protected structures representing cultural heritage of docklands area which had to be negotiated.


South Campshires Cycleway, Location



Comhairle Cathrach Bhaile Átha Cliath Dublin City Council


South Campshires Cycleway

- Pedestrian
- DualCycleway
- Road users
- Shops and businesses
- Stunning views
- Seating areas
- Bicycle stands
- Trees
- Boats
- Utilities





South Campshires Traffic Integration





South Campshires Cycleway Linkages





Due to existing levels a unique method of draining the cycleway through the Wicklow Granite elevating kerb stones had to be designed.


The existing roadway was already designed to take all of the surfacewater from a flood event so it was a matter of finding a solution which would not block up.

South Campshires Drainage





South Campshires Road, Cycleway, Flood wall, Trees, PublicLighting, Pedestrians, Timber Benches





Spectacular Views, Pedestrian Linkages, Tourism, Health, CO2 reduction, Championing Cycling to motorists





END