



GREAT WESTERN GREENWAY
Co Mayo, Ireland

Anna Connor Tourism Officer Mayo County Council



# **GREAT WESTERN GREENWAY**













### HUGE NATIONAL EXPOSURE — TV, Radio, Print, Social Media





























newstalk.

The New York Times



The Japan Times

THE IRISH TIMES

#### **JOBS IN A RECESSION**



#### **JOBS**

Restaurants, Hotels, Bike Hire etc (eg MPH 100 staff, 80k Rates)

#### **Greenway 2010**

€7m economic benefit to local economy 90 Jobs

Greenway 2016 €38m to local economy 200 jobs





# **Clew Bay**

#### **Special Area of Conservation**

European Natura 2000 Designated Site Code 001482





In a Europe now largely bereft of otters, the west of Ireland remains a stronghold. Burrishoole Bridge is an excellent place to spot otters catching shore crabs and fish or resting on the shore.



The west facing waters of Clew Bay lie between the Nephin Mountains to the north and Croagh Patrick to the south.

Clew Bay, with its fabled "365" drowned drumlin islands, is one of the most spectacular seascapes to behold in Europe.

The complex of islands and interlocking bays support a rich marine ecosystem and numerous species including; Grey Seals, Otter, Common Dolphins, Atlantic Salmon, Barnacle Geese, Arctic Tern, Curlew, Belted Beauty Moth and Green Tiger Beetle.









# **Owenduff Nephin**

#### **Special Protection Area for Birds**

European Natura 2000 Designated Site Code 04098





The Peregrine is renowned for reaching speeds of over 320 km/h during its hunting stoop, making it the fastest member of the animal kingdom. It preys almost exclusively on medium-sized birds but will occasionally hunt small mammals, small reptiles or even insects..



The Owenduff Nephin SPA covers the Nephin Mountain Range and Ballycroy National Park stretching from the Great Western Greenway to the Ceidé Fields of the North Mayo coast.

#### The Owenduff Nephin range

is home to the largest expanse of Blanket Bog in Europe, covering some 25,000 hectares.

The vast blanket of peat, created by sphagnum mosses layed down over millennia, absorbs immense quantities of carbon and precipitation from the atmosphere, militating against global warming and flooding. The site supports a number of rare plants, notably Marsh Saxifrage, Bog Orchid and Marsh Clubmoss. Avian species include Greenland White-fronted Goose, Merlin, Peregrine Falcon and Golden Plover.







# **Curraun Plateau**

#### **Special Area of Conservation**

**European Natura 2000 Designated Site Code 000485** 





To survive on the low nutrient peat soil the Sundew has evolved into a carnivorous plant. Its red tentacles secrete a sticky gel which trap and digest its insect prey.



The Curraun Plateau dominated by Curraun Hill and Cortún, and is separated from the west mayo mainland by Bellacragher Bay.

Curraun Plateau is joined to the west Mayo mainland at Mallaranny (Mulranny) by a narrow land-link known as an "isthmus".

The Curraun massif is dominated by heath featuring Ling Heather, Cross-leaved Heath and the taller Irish or Mediterranean Heather, which is confined to Mulranny. Woodland at Bellacragher Bay is dominated by Alder and Willow with fine Oaks, Ash, Silver Birch and Scots Pine also present. The woodland is rich in birdlife including Goldcrest, Tree Creeper, Spotted Flycatcher and Willow Warbler.







# - EDEN& M. - The-Great-Western-Greenway-

The Burrishoole Loop Walks some remarkable sites and scenery and special interest sites including Burrishoole Friary, Rockfleet Castle and the Salmon Lake, Lough Fiach







Landscape Photography by Images of Mayo (Eamonn McCarthy)

# **EXPERIENCES ALONG THE GREENWAY**















#### **WHAT HAPPENED**

**BUILD IT.....THEY WILL COME** 





Visitor Increase 45,000 (2010) - 265,000 (2018)

# MAYO ON THE MAP





#### **GREENWAY BRAND**















#### WHY WAS IT SO SUCCESSFUL?



**NOVEL** - 1<sup>st</sup> Greenway, Huge Stories

**COUNTRY WIDE EXPOSURE - collaborative** marketing

**SCENIC & SAFE** 

ESTABLISHED DESTINATION - Westport & Achill Island - Varied Landscapes

**INCLUSIVE** – Source of huge local pride

**INDUSTRY COLLABORATION - Unified Approach** 



# **GOING TO THE NEXT LEVEL** MAYO.IE **Greenway in Context Reasons for Success Challenges Sustaining the Greenway** Going to the next level **Future Ahead**

#### **GOING TO THE NEXT LEVEL**



#### **PRODUCT DEVELOPMENT**

- Add More Product & Experiences
- Link Experiences

# ROUTE GREENWAY TO POPULAR ATTRACTIONS

#### **INNOVATION**

- Dark Skies
- Vibrant Festival & Events
- Marketing



INTEGRATE WITH NATIONAL & INTERNATIONAL OFFERINGS



# **PRODUCT DEVELOPMENT - GREENWAY ADVENTURES**





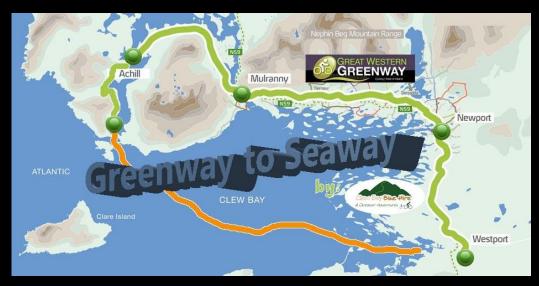






# GREENWAY TO SEAWAY (Land and Sea offering)









# PRODUCT DEVELOPMENT – FOOD TRAIL

GOURMET



# The Gourmet Greenway Food Trail

A Food Trail along the greenway showcasing the best of artisan foods

Kellys of Newport













# **ROUTING GREENWAY TO KEY ATTRACTIONS**











# **ROUTING GREENWAY TO KEY ATTRACTIONS**









CROAGH PATRICK
NATIONAL FAMINE MONUMENT

# **ROUTING GREENWAY TO KEY ATTRACTIONS**









WILD NEPHIN NATIONAL PARK



# **POTENTIAL OPPORTUNITIES.....Next Generation of Tourism**





WILD NEPHIN NATIONAL PARK







# **INNOVATION – Next Generation?**









WILD NEPHIN DARK SKIES & PROPOSED OBSERVATORY

#### **GREENWAY FESTIVALS & EVENTS**





Maintain & Develop a Vibrant Festival Calendar

GREENWAY MARATHON GREENWAY 10K WESTPORT SEA2SUMMIT WALKING FESTIVALS







#### **INNOVATION – Marketing & Sales**



#### WHAT DID WE DO?

#### **INNOVATIVE FILM PRODUCTIONS**

- Story with Scenic backdrop, Music
- Short Clips with impact
- Targeted TV Advertising Campaigns –
   Major Sports events, Afternoons
- Combined Campaigns with industry/Agencies



#### **COLLABORATE WITH FÁILTE IRELAND & TOURISM IRELAND**

- Produce & Share High Quality Content
- Splice & Dice



# GREENWAY - INTEGRATION INTO EUROVELO



#### **EUROVELO**

International Branded Cycling Route
Growth Market - International Touring Cyclists

#### **Atlantic On bike:**

- Interreg transnational project 7 countries
- Access to European Funding
- Learnings La Vélodyssée
- Route development




# GREENWAY A SIGNATURE EXPERIENCE ON THE WILD ATLANTIC WAY



#### **WILD ATLANTIC WAY**

#### **Greenway Experience:**

Immersive
Local Engagement - authentic
Explore Hidden Gems
Extended Dwell Time
Creates Lasting Memories



#### **Huge Platform:**

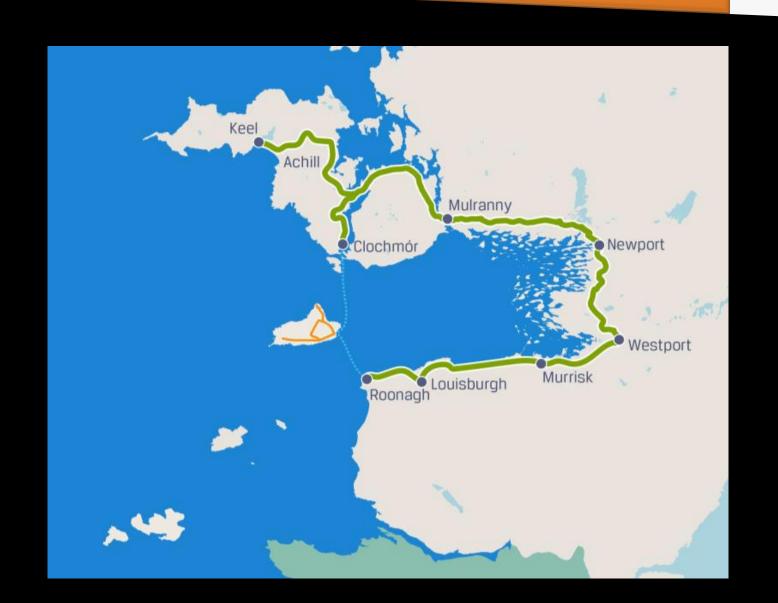
Collaborative Marketing
Consistent Marketing Exposure
Access to Overseas Visitors



# **GOING TO THE NEXT LEVEL** MAYO.IE **Greenway in Context Reasons for Success Challenges Sustaining the Greenway** Going to the next level **Future Ahead**

### **FUTURE AHEAD - GREENWAY OF SCALE**





# **GREENWAY OF SCALE – LONGER TERM**



